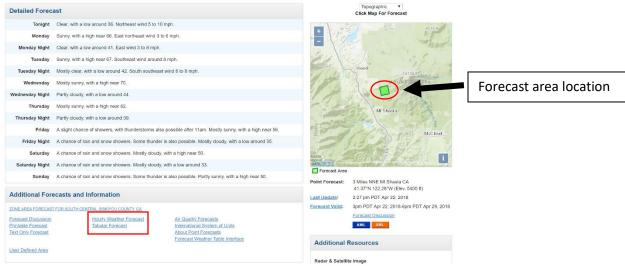


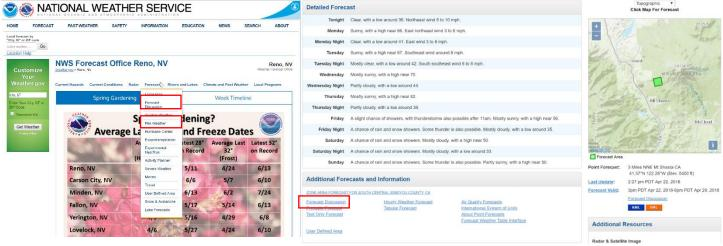
Weather Resources that Aid the NORCAL Burner



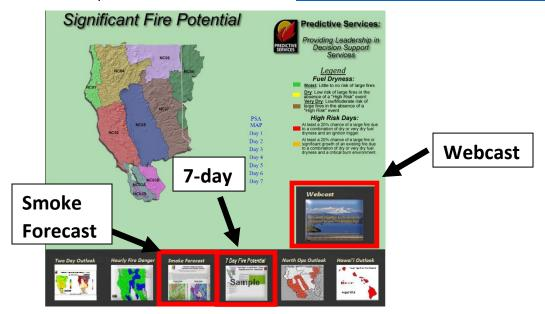
- 1. NWS Red Flag Warning-Fire Weather Watch: https://www.wrh.noaa.gov/fire2/cafw
- 2. NWS hourly Tabular and Graphical Forecasts:
 - a. https://weather.gov
 - b. Move cursor to the appropriate location on the map.
 - i. Choose local forecast office.
 - ii. Example: North Central CA or NW CA Coast
 - c. Scroll down webpage to area map.
 - i. Double click on map at approximate location for the burn.
 - d. Scroll down to small map (right side).
 - i. Refine your location by moving the cursor in the map and double clicking.



- ii. Choose either Hourly Weather Forecast or Tabular Forecast highlighted by the red box.
- e. Forecast's are in 2 day increments. Pick and choose which elements you want to display.
- f. Remember to bookmark the webpage for future use.
 - Notice lat/long in the web address.
 - ii. You can change the lat/long when you change project location.
- g. NWS Text Discussions: Area Forecast Discussion (2 methods)



- h. Fire Weather Planning Forecast Discussion
 - i. Choose "Fire Weather" in drop down menu.
 - ii. Double click on the map.
 - iii. Or visit https://www.wrh.noaa.gov/fire2/cafw and click on the map.
- 3. North Ops Predictive Service Website: https://gacc.nifc.gov/oncc/predictive/weather/index.htm



- 4. High Resolution Weather Models
 - a. CANSAC WRF: https://cansac.dri.edu//cansac_output.php?model=wrf
 - i. 2km domain: Sfc 10m Wind speed or Sfc RH (NW quad)
 - b. HRRR: https://rapidrefresh.noaa.gov/hrrr/HRRR/Welcome.cgi?dsKey=hrrr_ncep_jet
 - i. Change domain to NW
 - ii. Weather fields: 10m Wind, 10m wind gust, 2m RH, Composite Reflectivity, total acc
 - c. Tropical Tidbits: https://www.tropicaltidbits.com/analysis/models/
 - i. Click on Mesoscale tab and choose NAM3km
 - ii. Click on Region tab and choose Southwest
 - iii. Click on Precip/Moisture tab and choose from several useful fields like MSLP & Precip (Rain/Frozen)
- 5. Air Resource Board Met Program: https://www.arb.ca.gov/smp/met/met.htm
 - a. Choose Air Basin and click on it.
- 6. Missoula Lab Fire Weather Alert System (FWAS): https://weather.firelab.org/fwas/
 - a. Set your location
 - b. Name alert
 - c. Set your watch radius
 - d. Set expiration time
 - e. Set weather thresholds
 - f. Input contact info (cell # or email)